

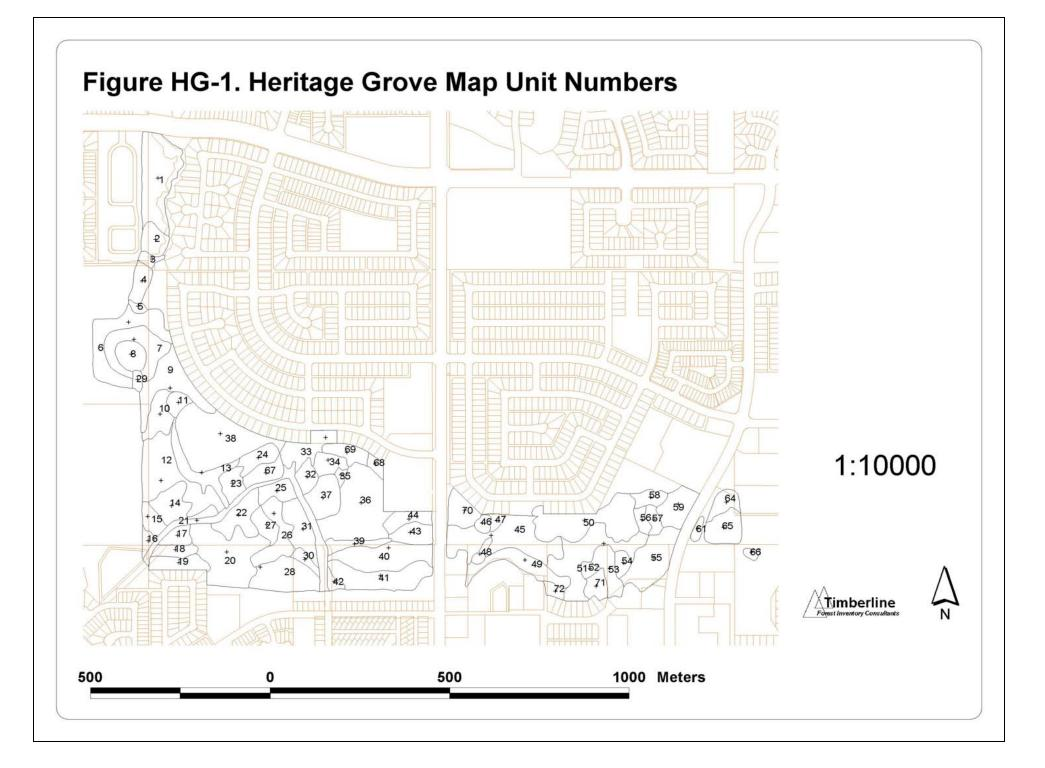
# Urban Forest Management Plan Volume 2. Map Folio

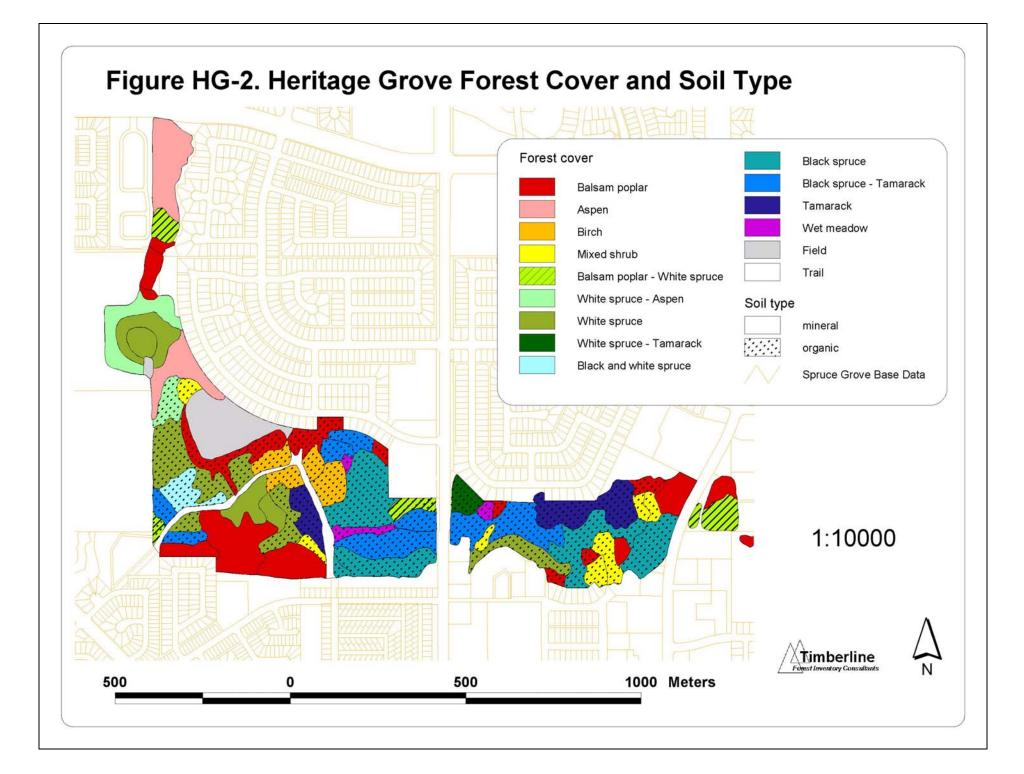
Timberline Forest Inventory Consultants Edmonton, Alberta

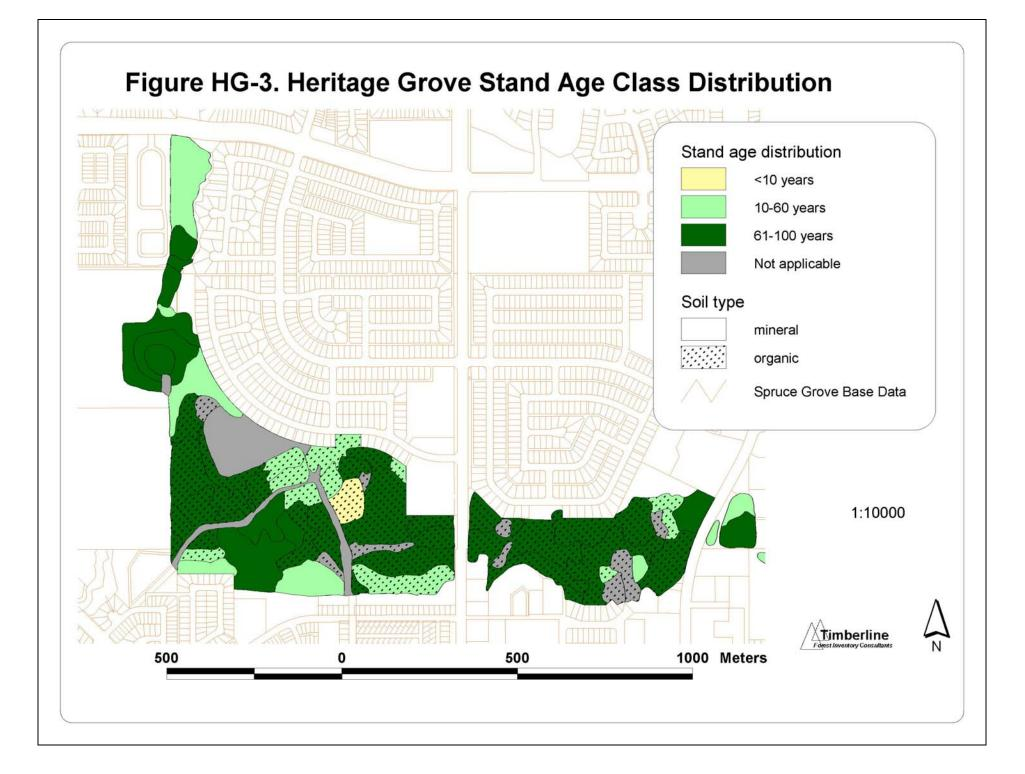
December 2004

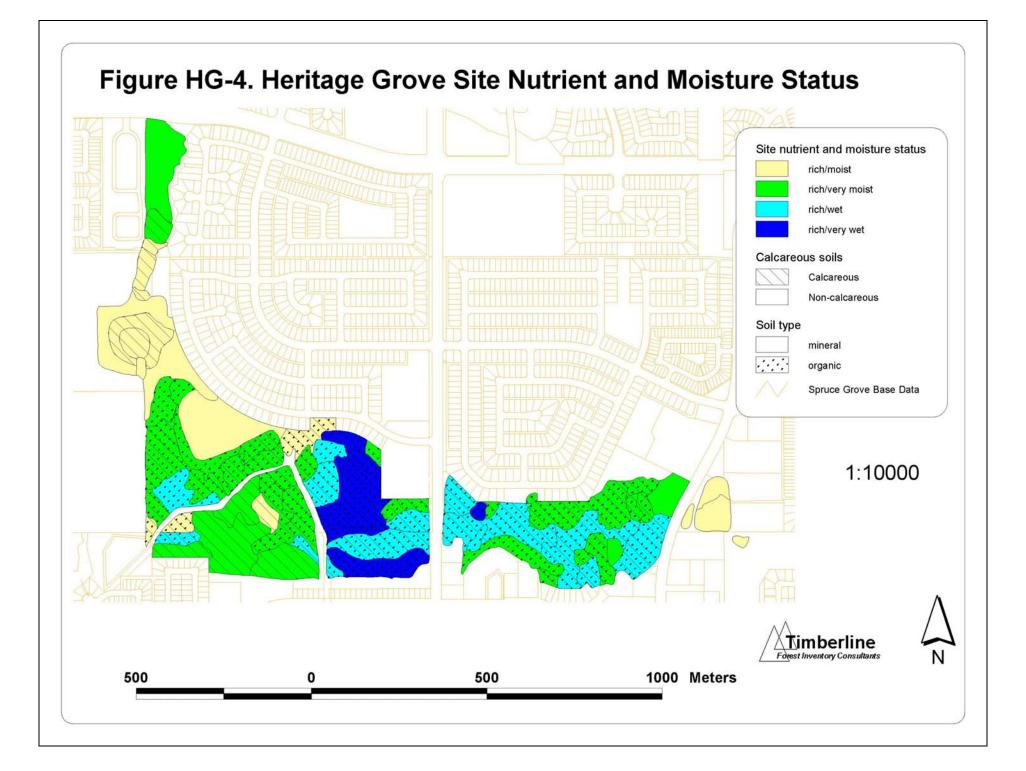
This volume accompanies Volume 1 of the City of Spruce Grove Urban Forest Management Plan. There are four sections in Volume 2 corresponding to each of the four forests that are considered in the management plan. Background information on how the theme values were determined and how they relate to forest management is given in Volume 1.

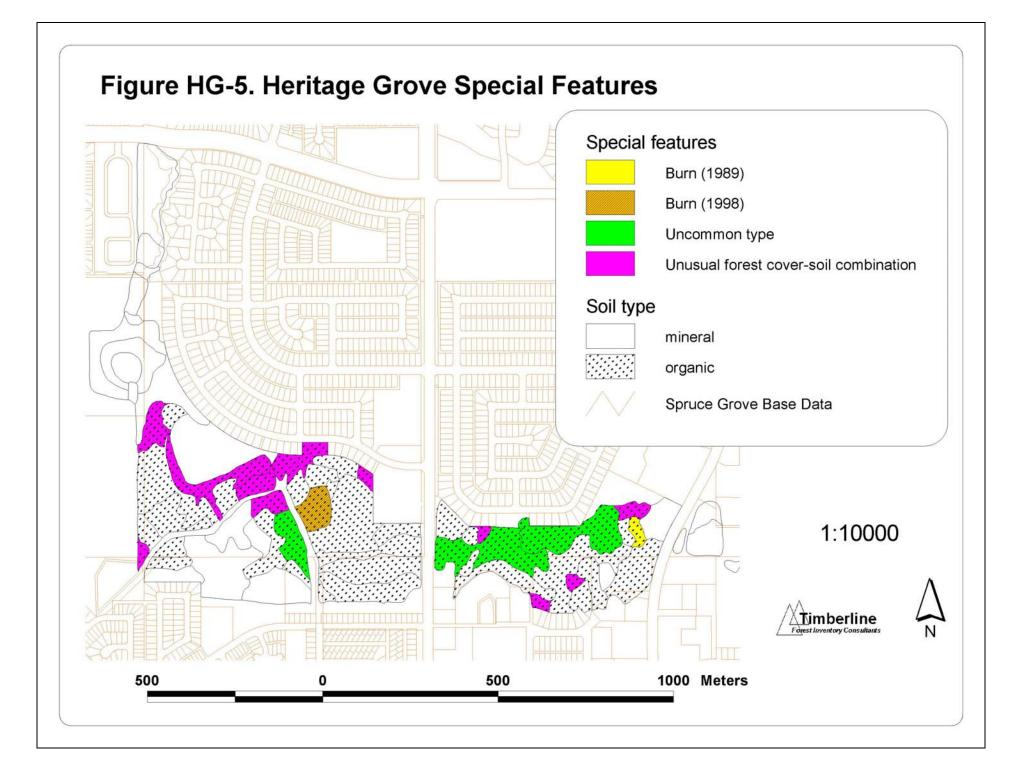
### **Heritage Grove Maps**

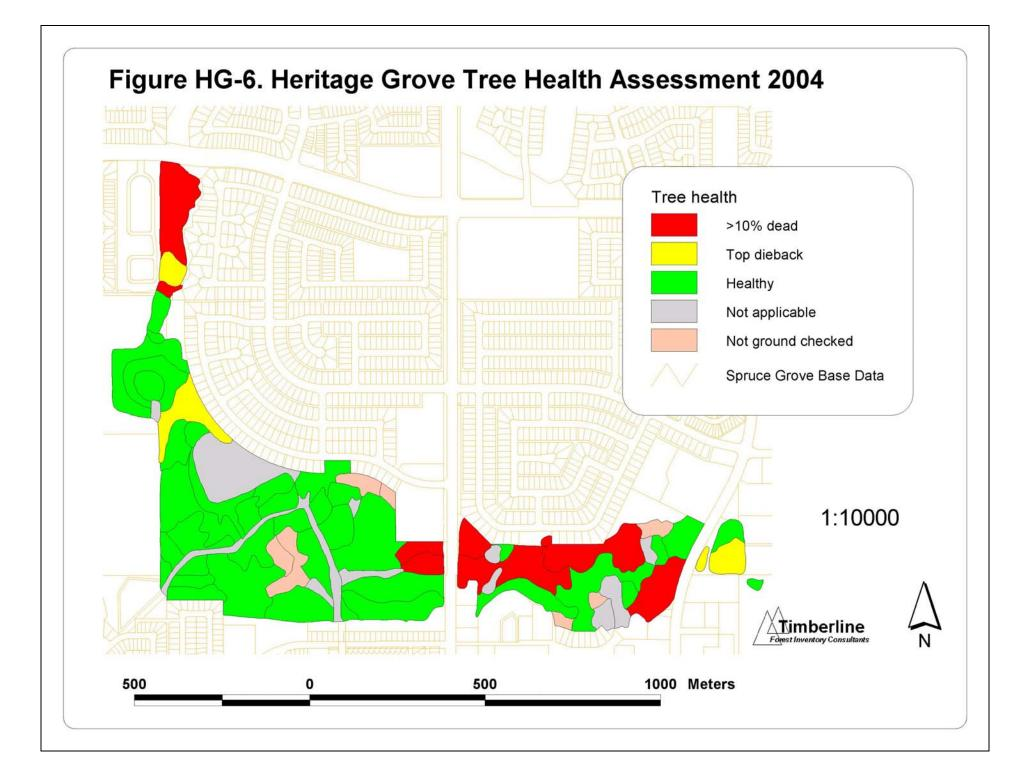


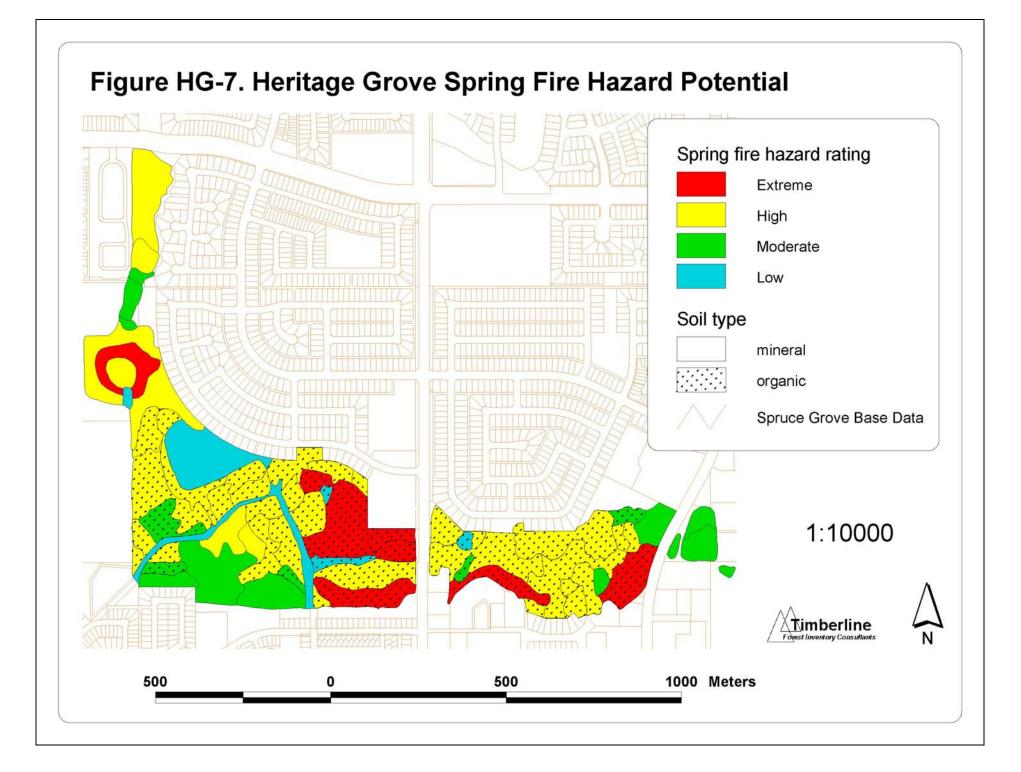


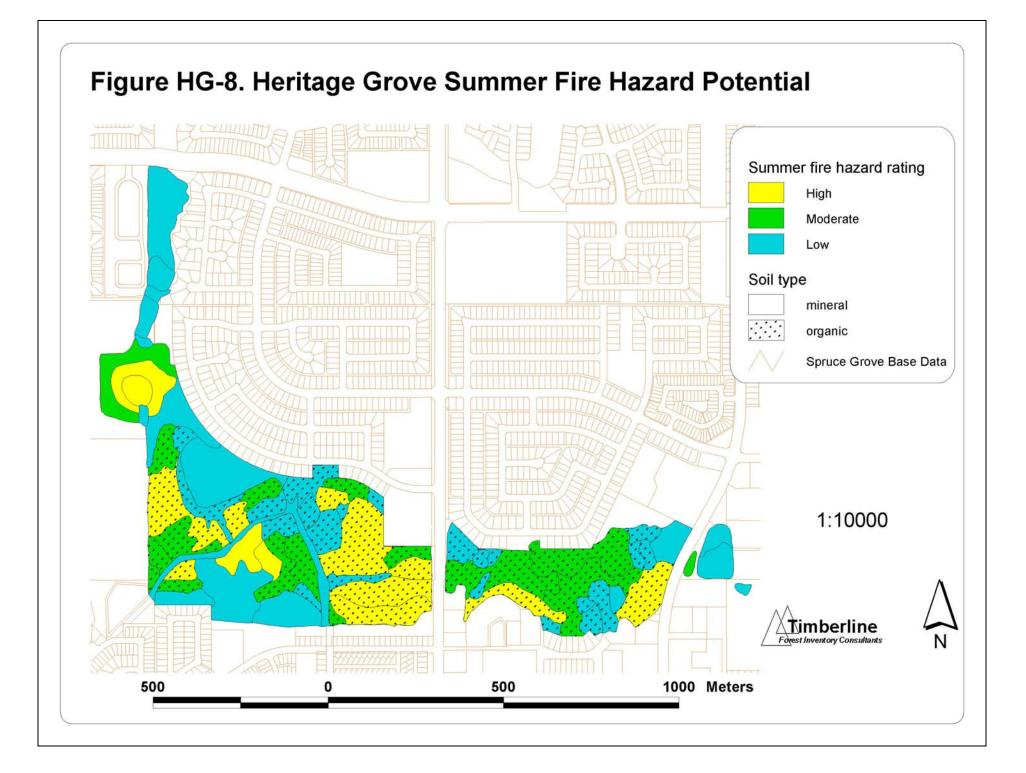


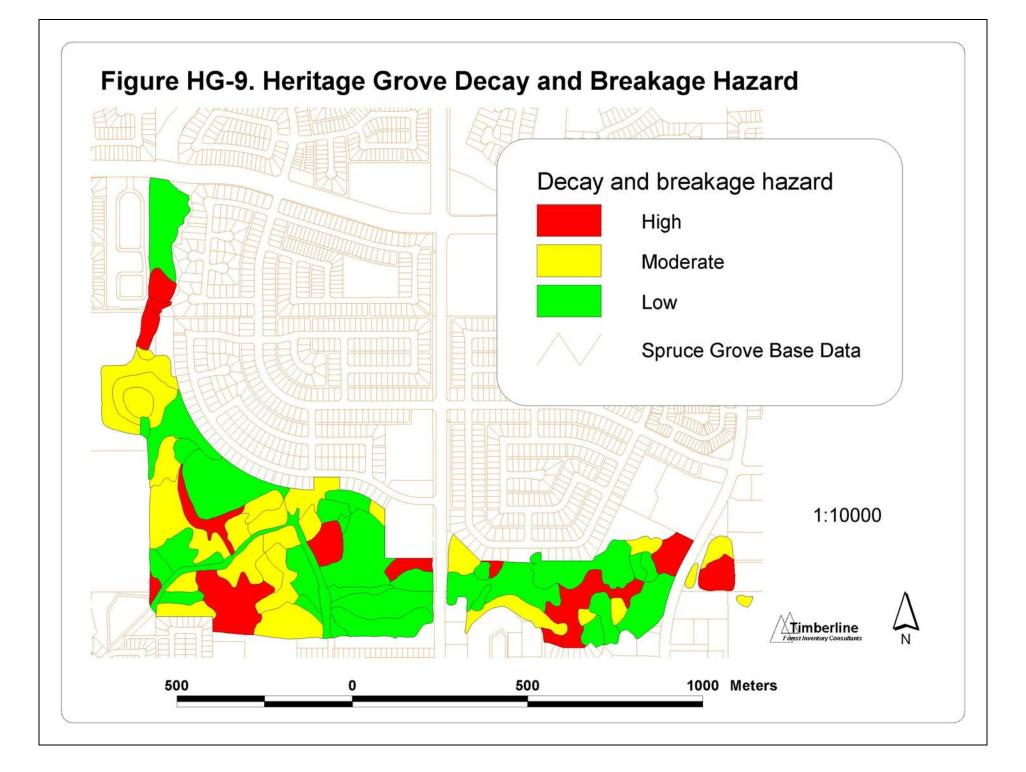


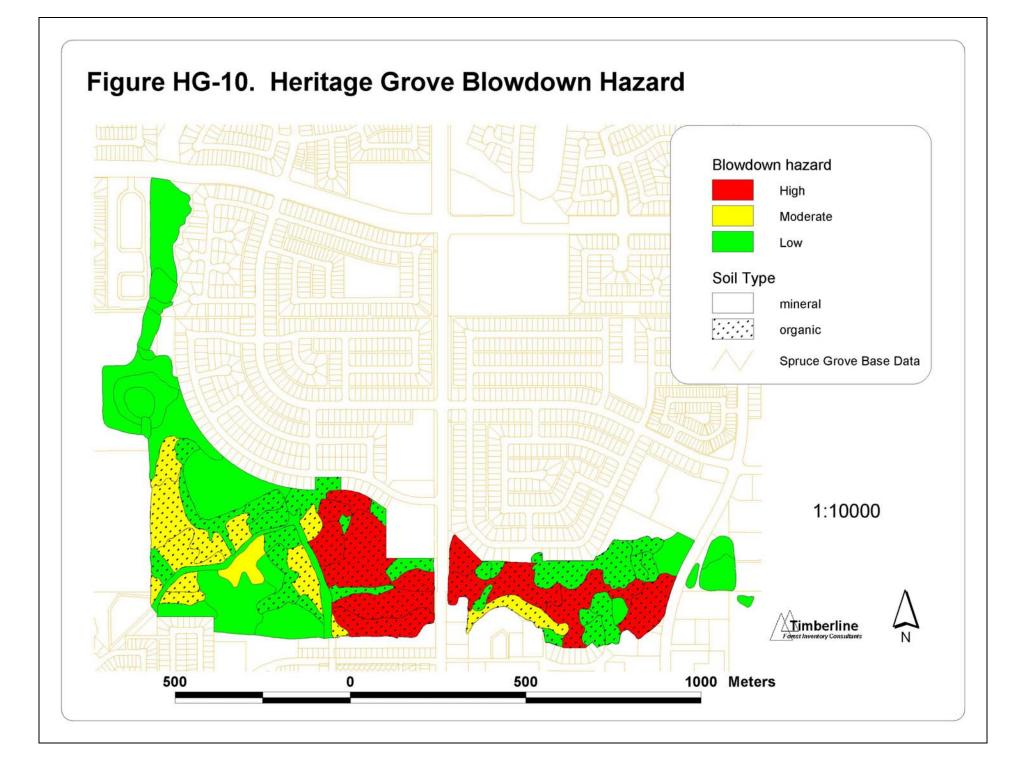


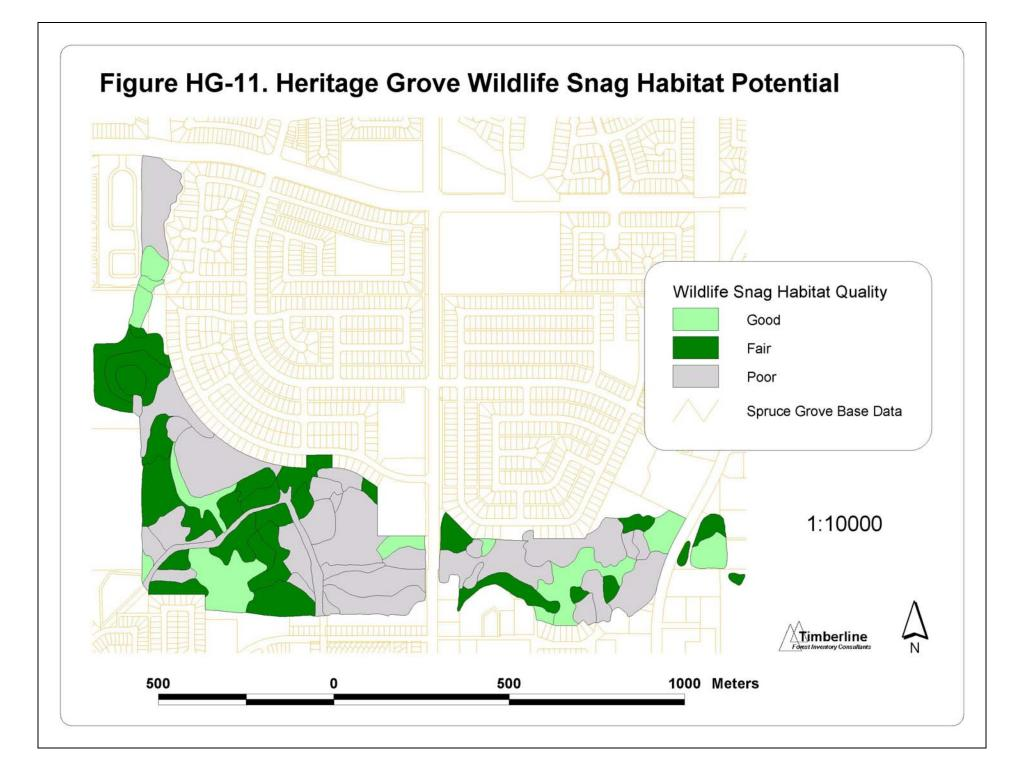












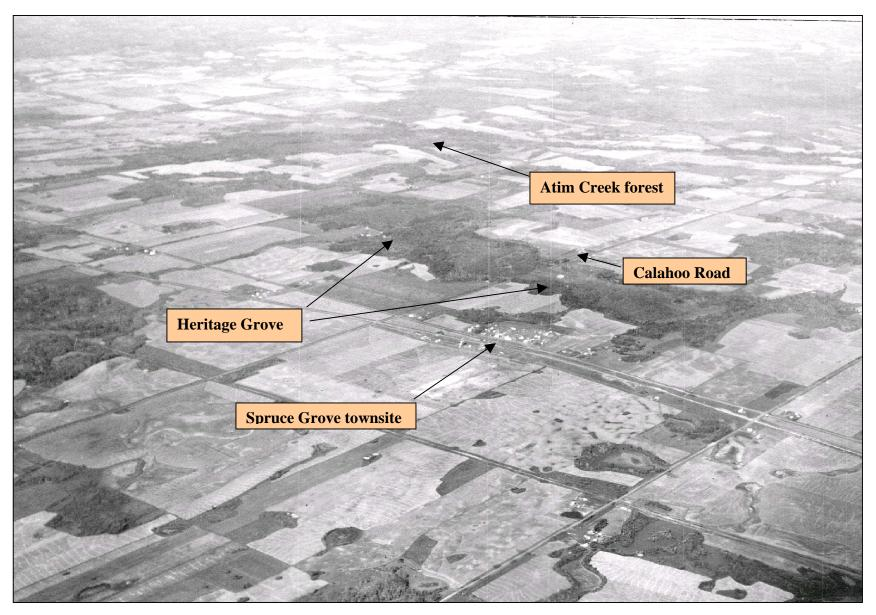
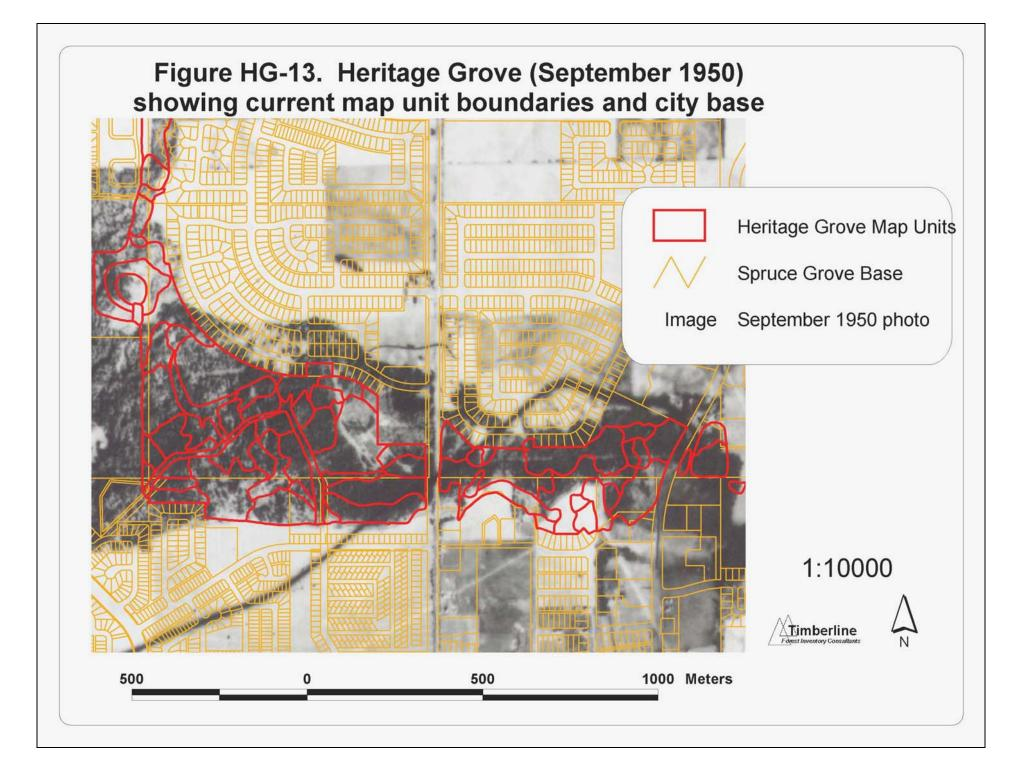
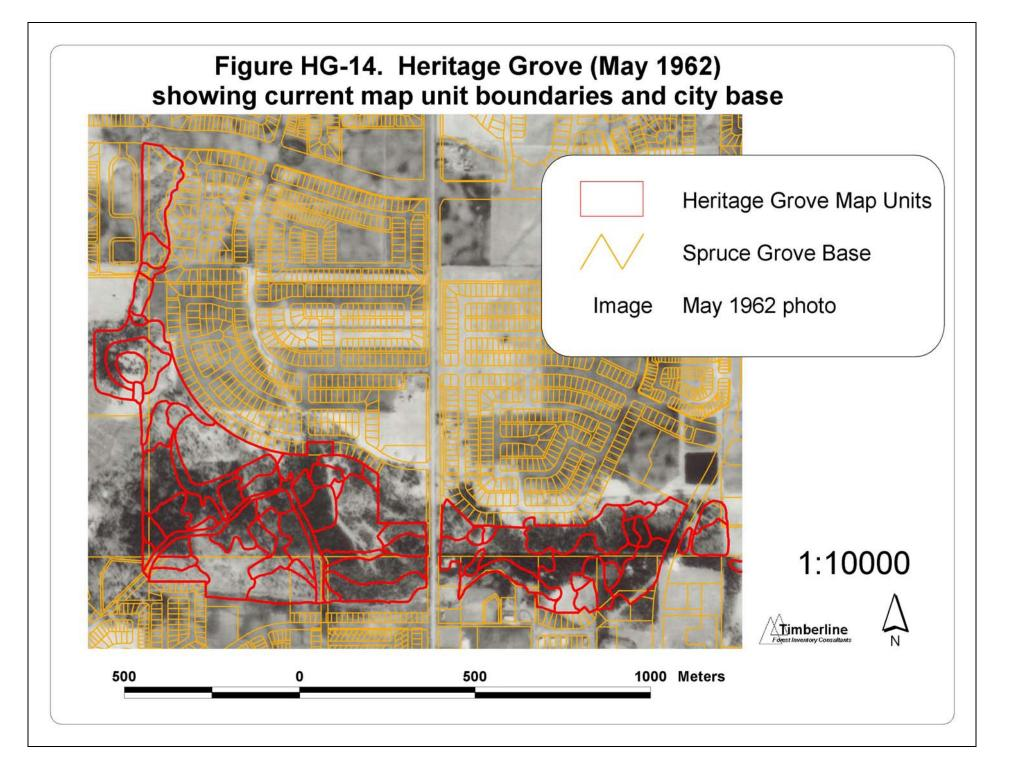
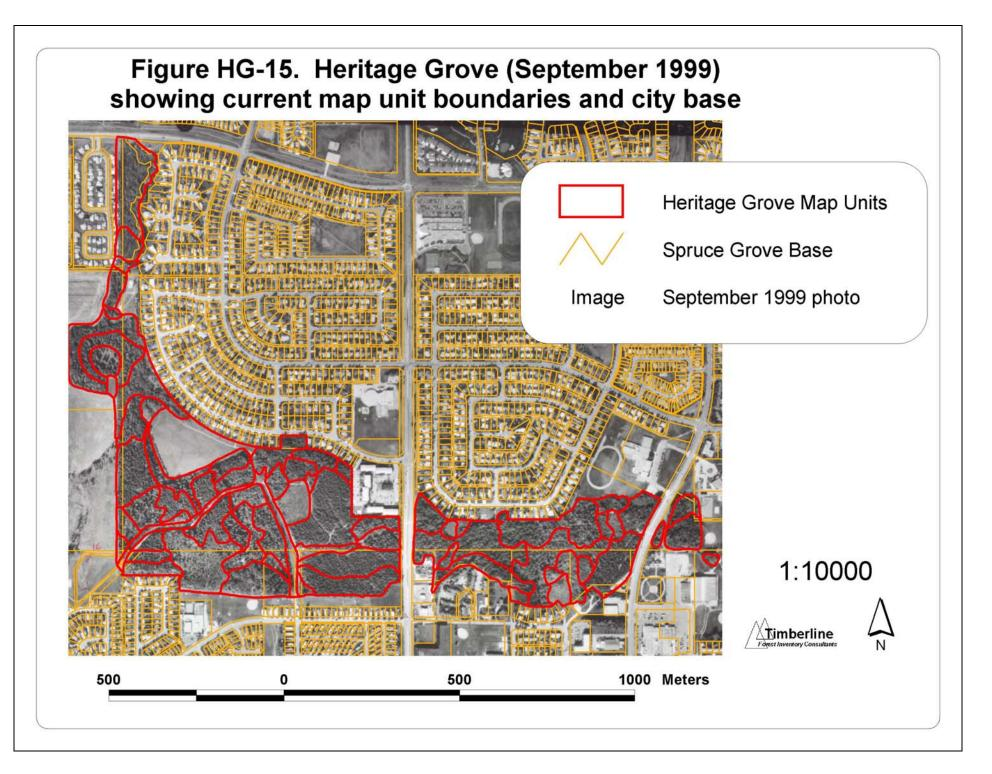


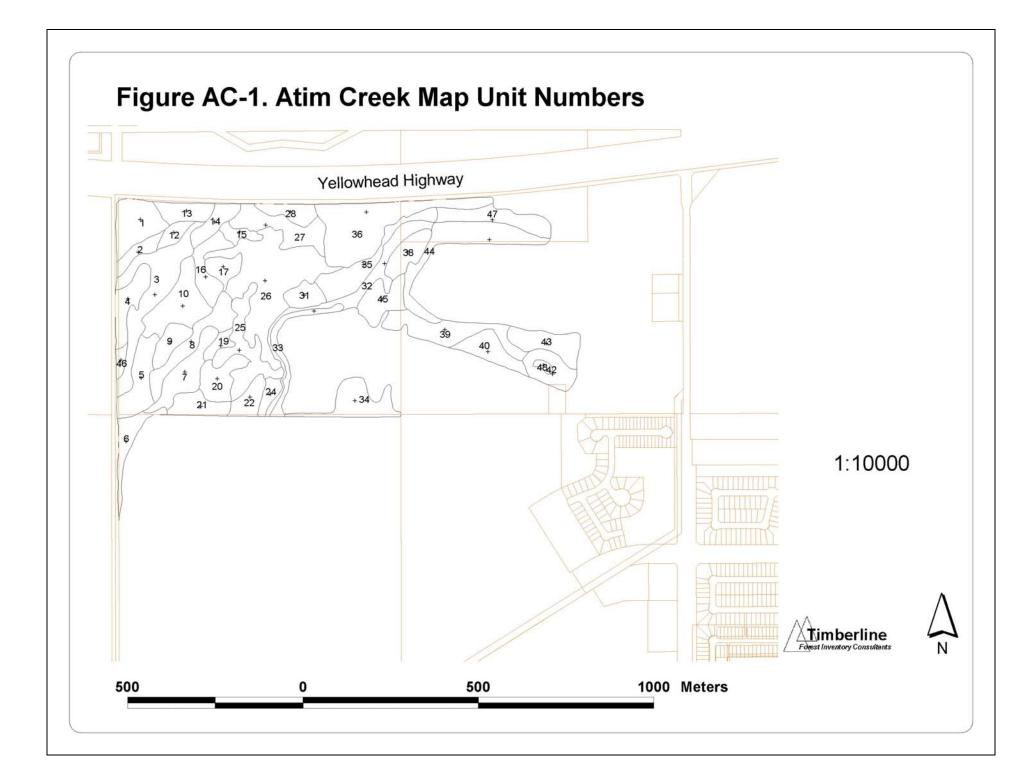
Figure HG-12. Heritage Grove and Atim Creek, 1920's

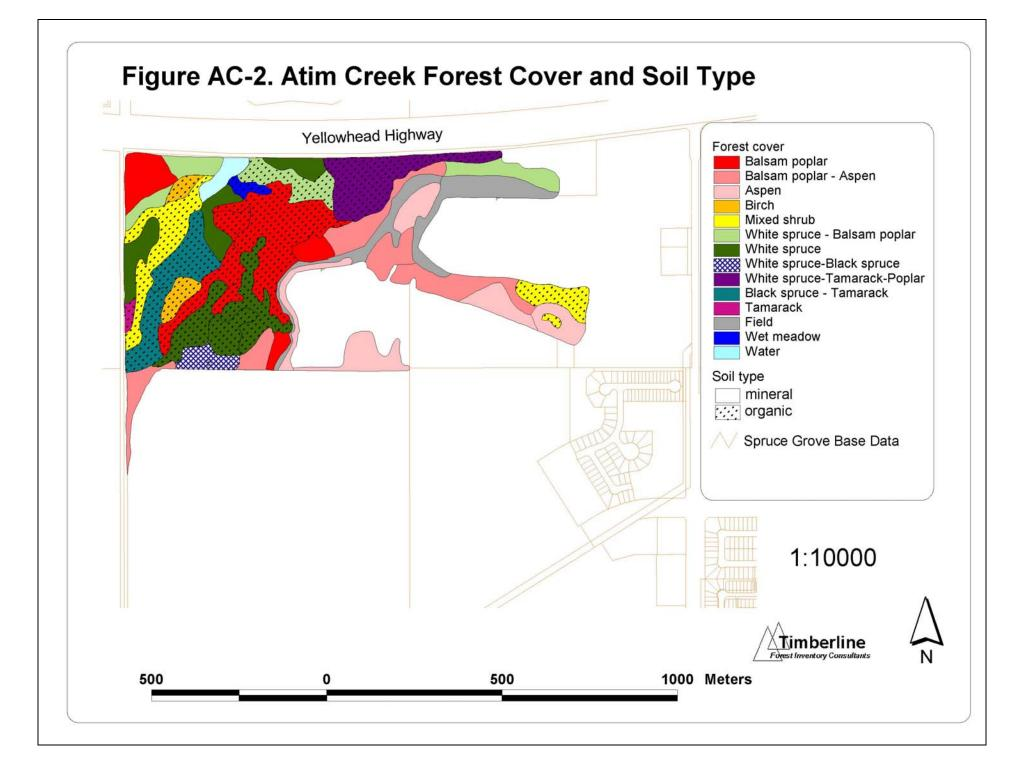


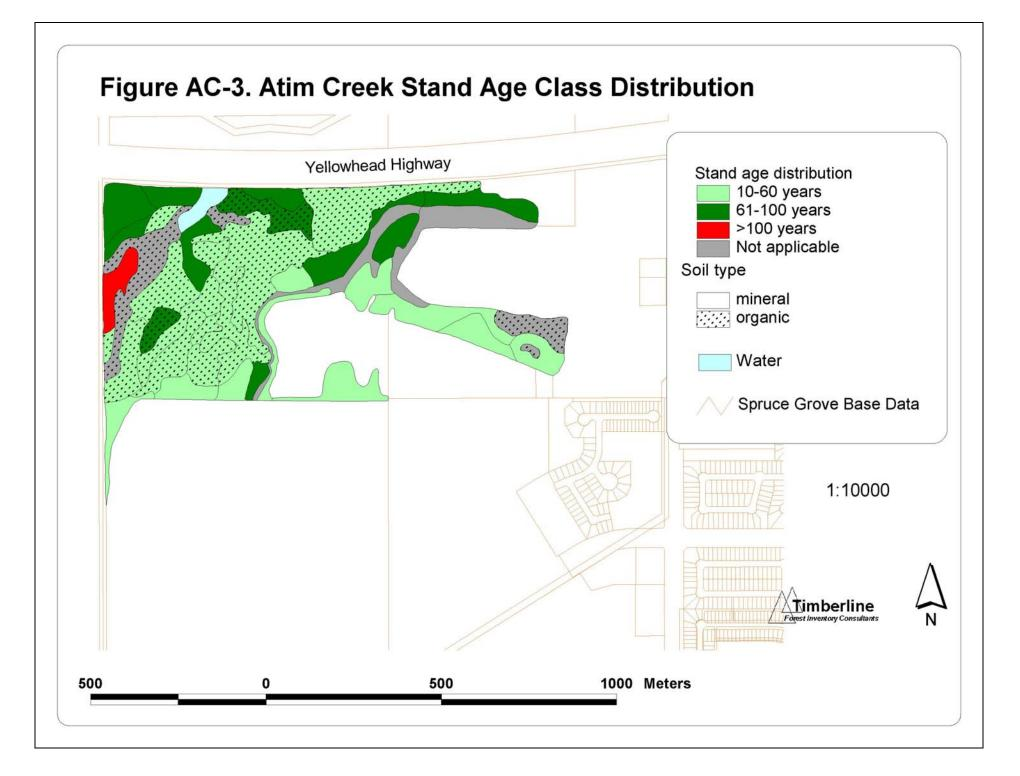


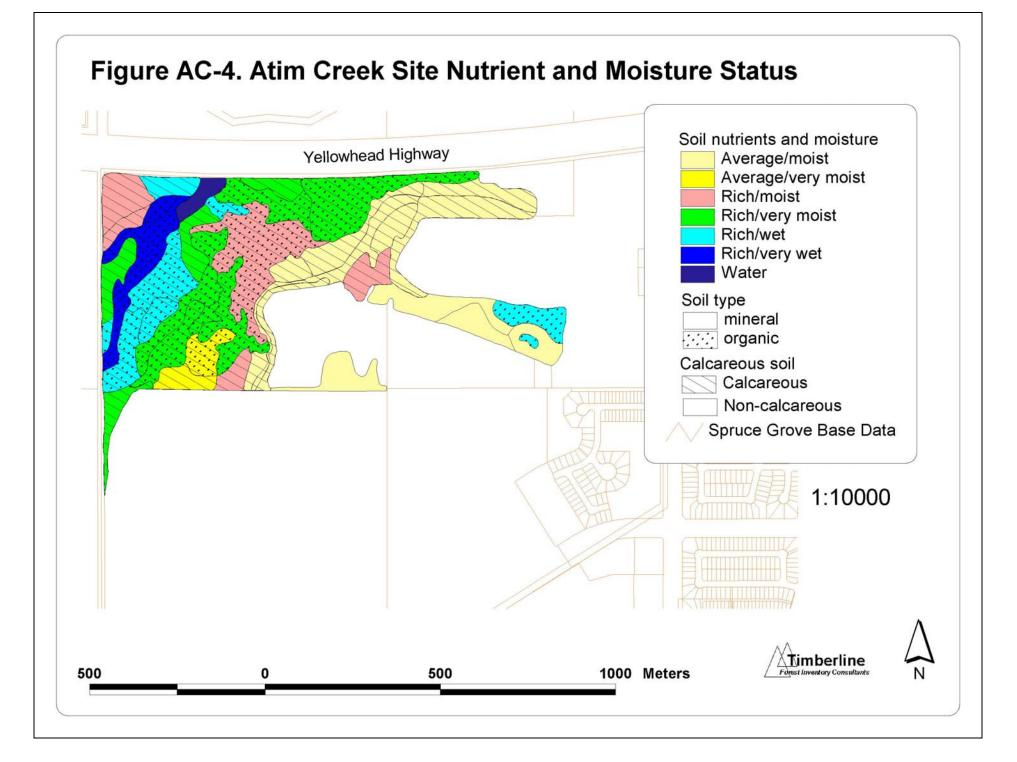


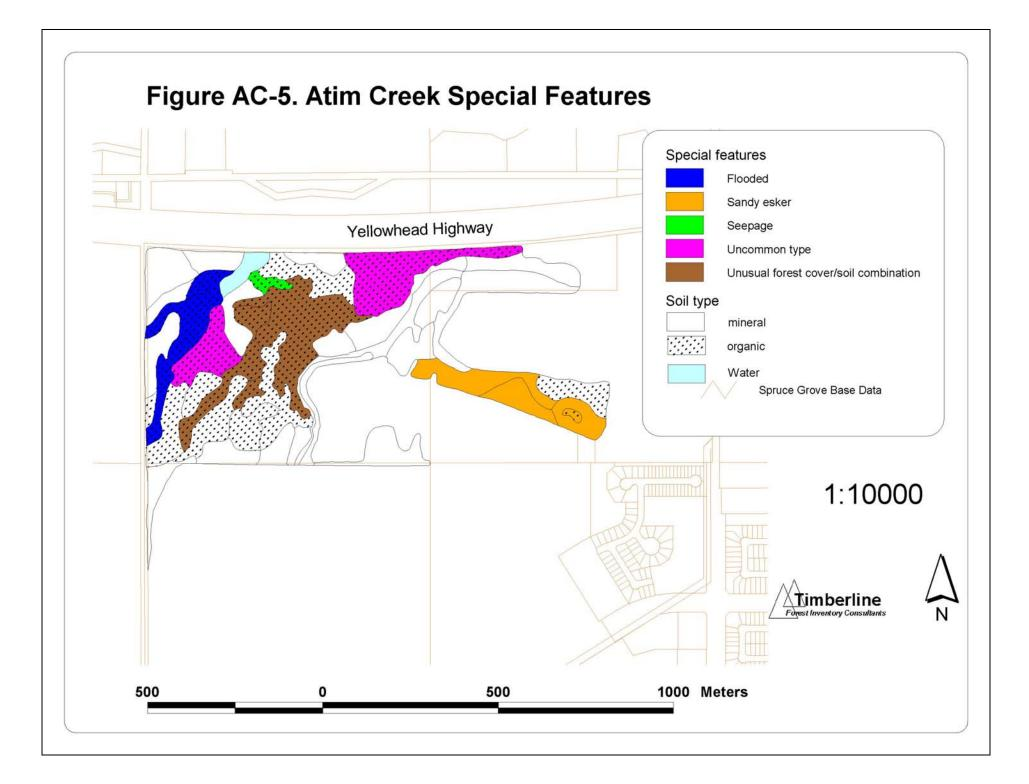
### **Atim Creek Forest Maps**

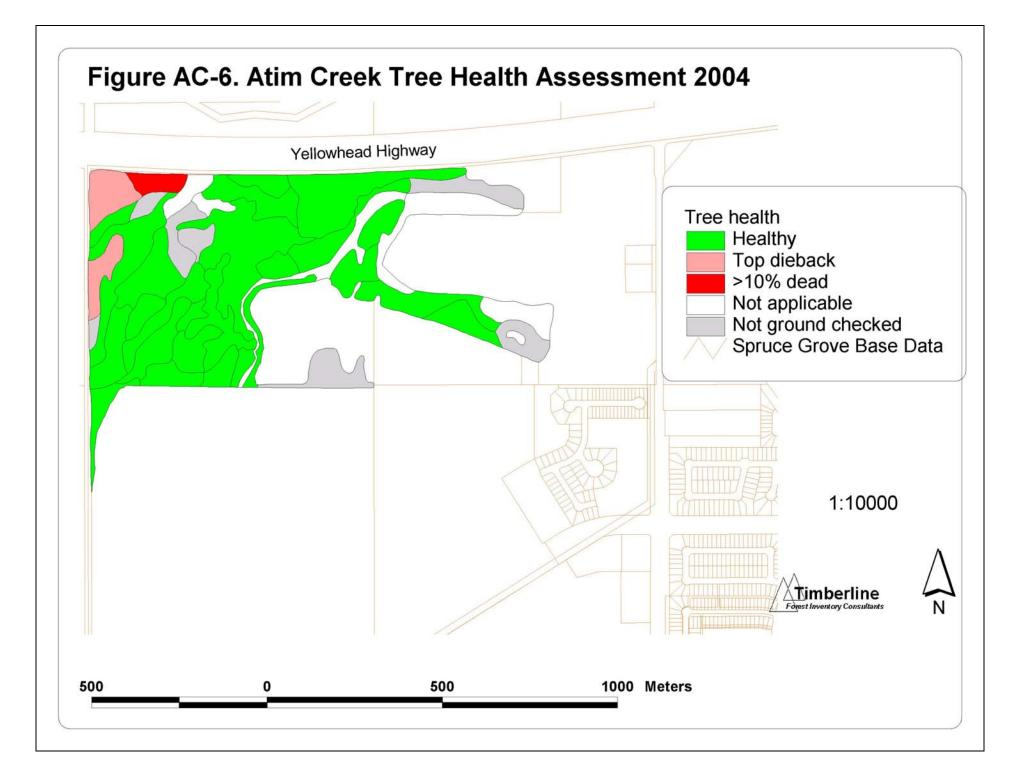


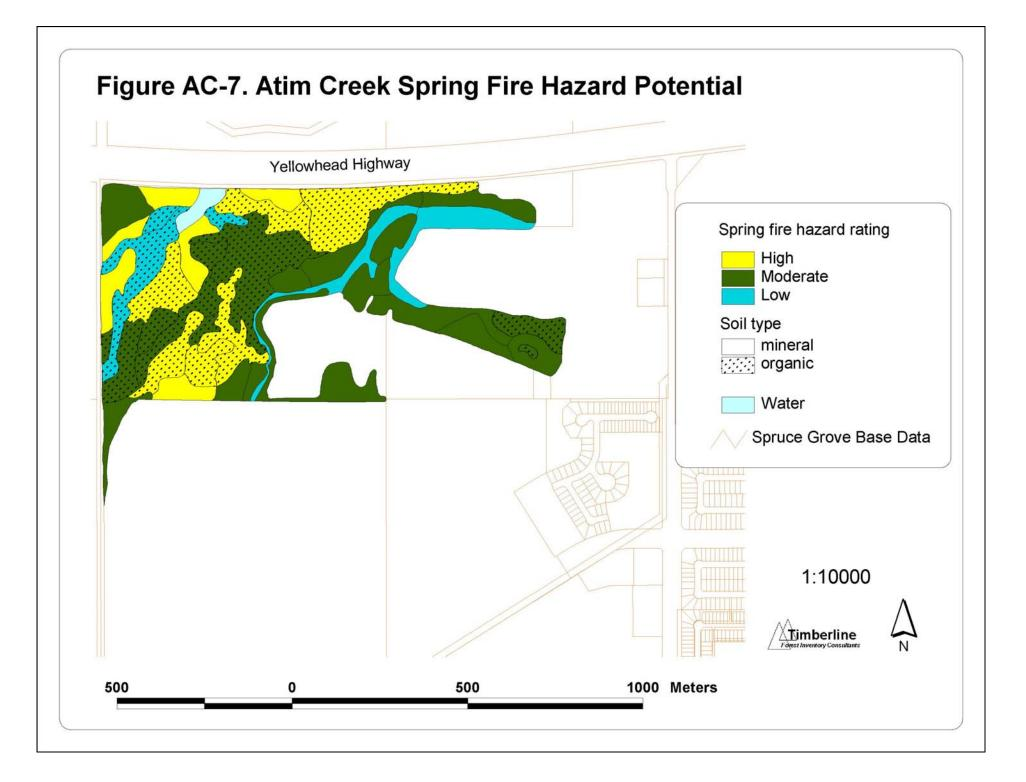


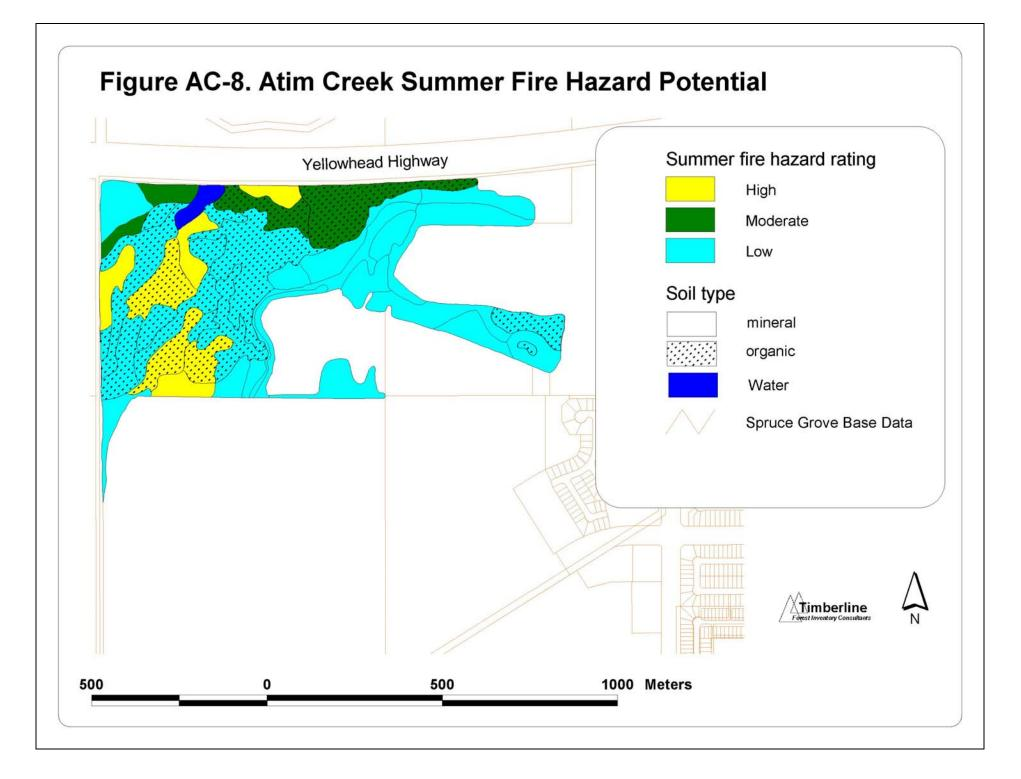


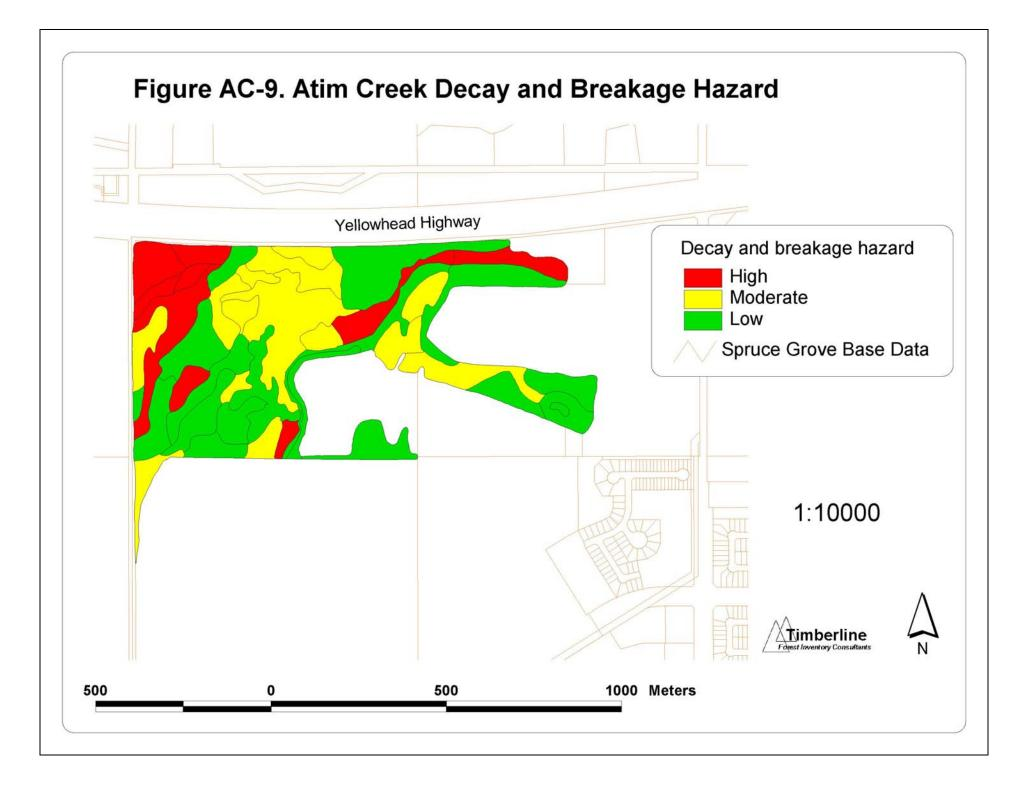


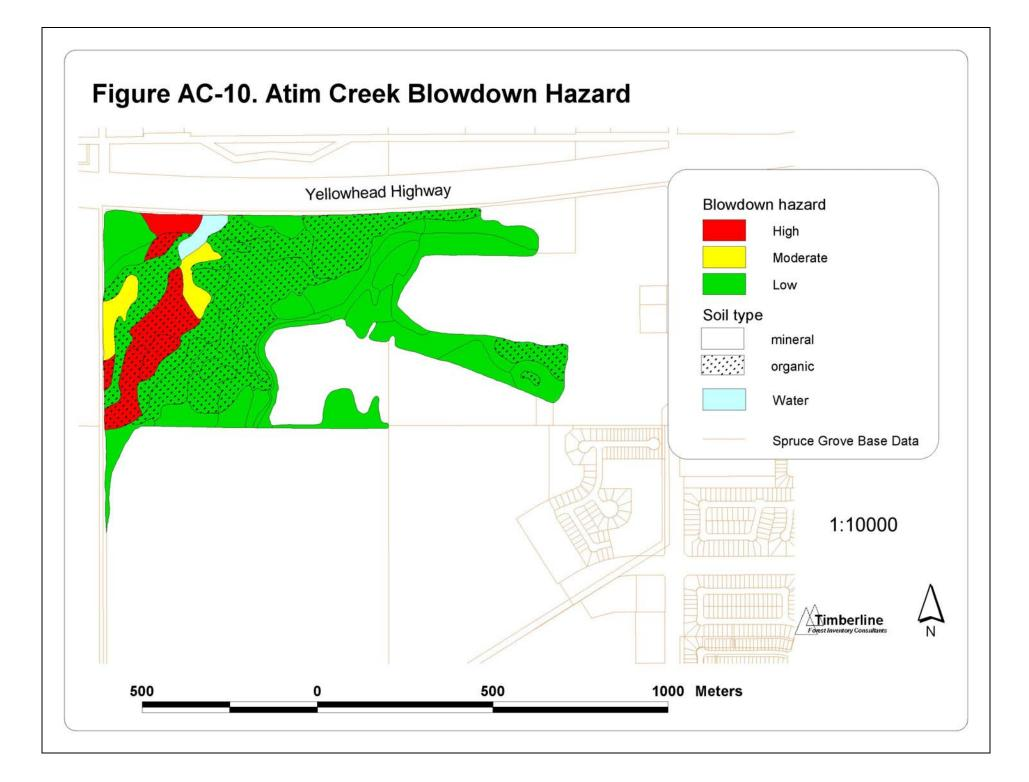


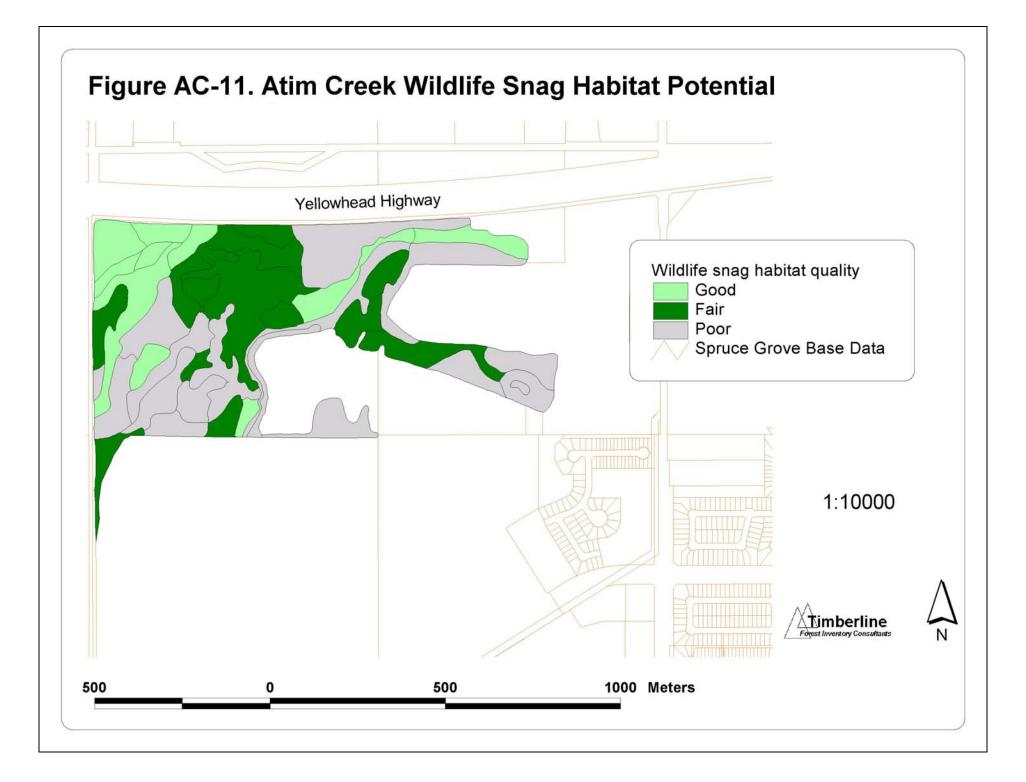


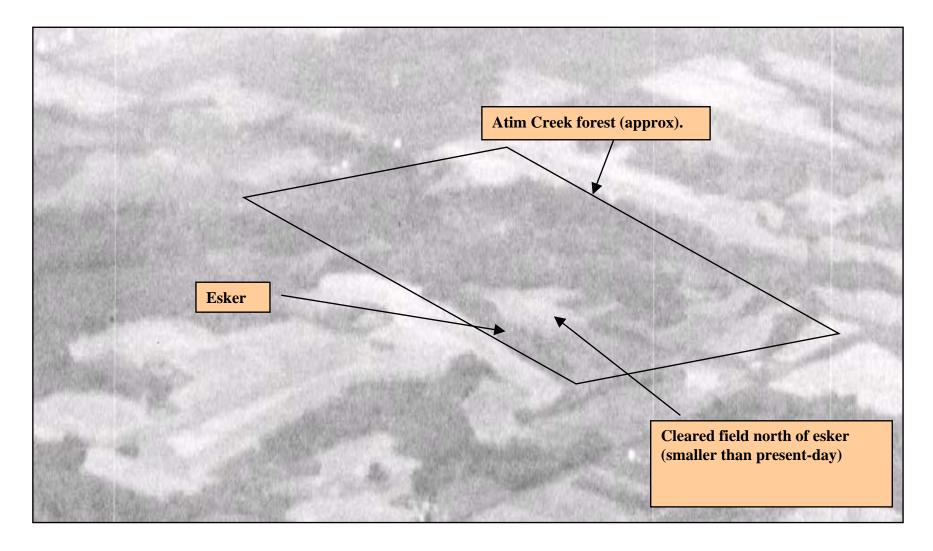












#### Figure AC-12. Atim Creek Forest, 1920 oblique photo

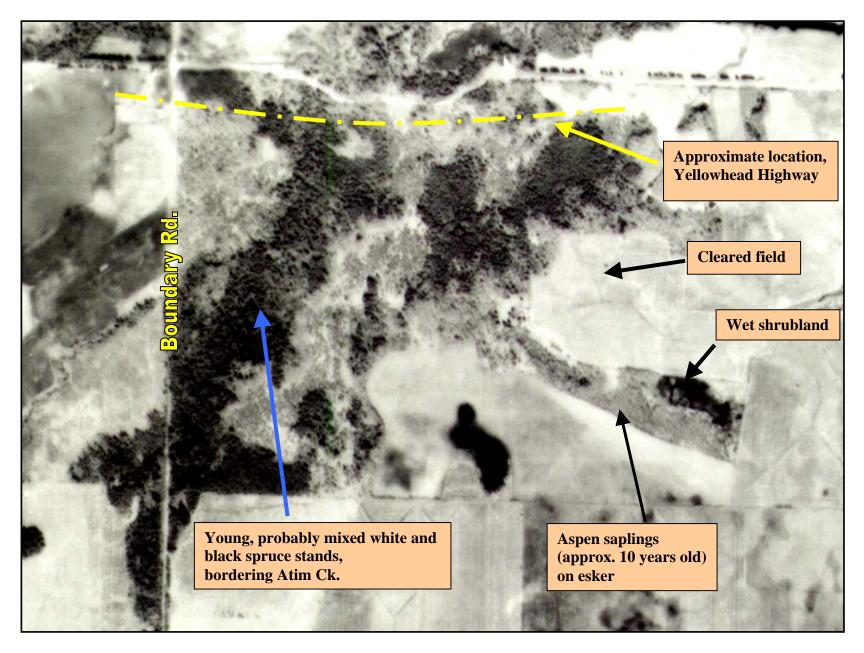
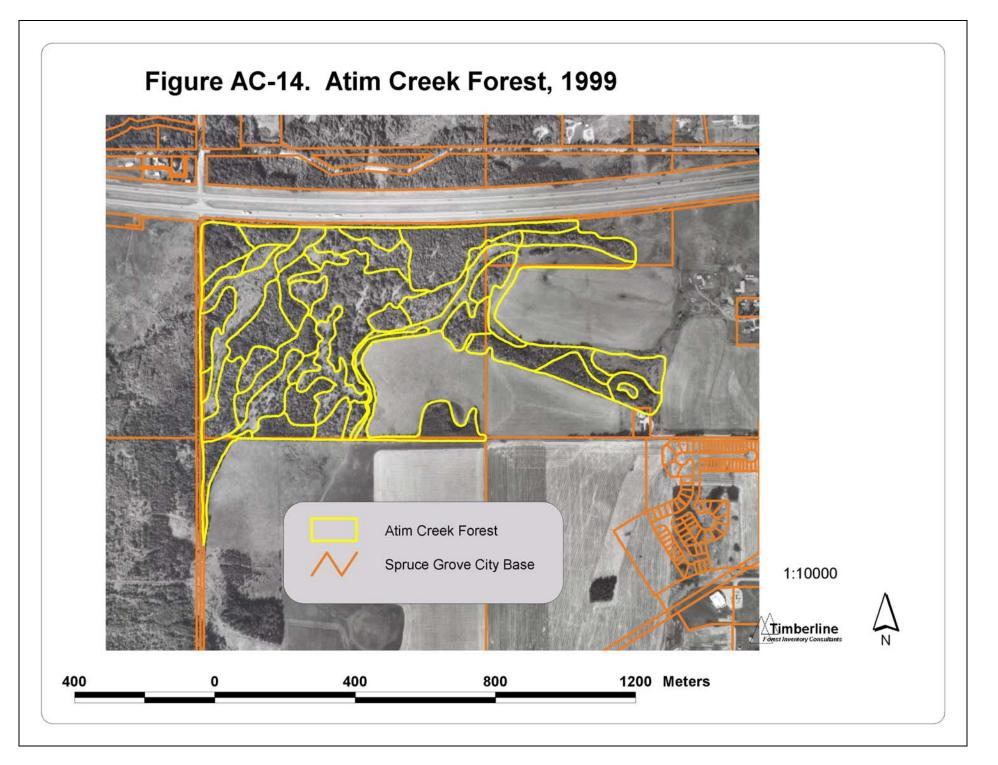
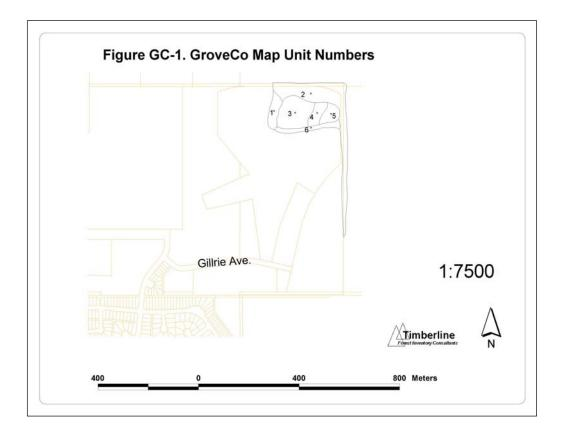
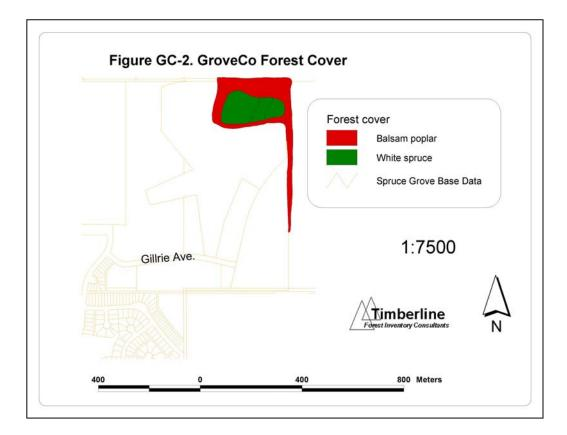


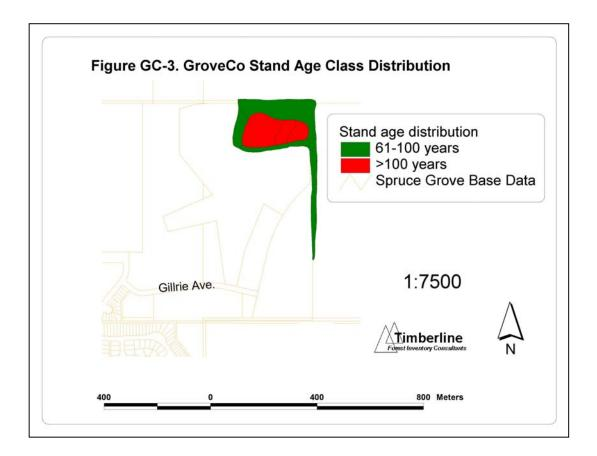
Figure AC-13. Atim Creek Forest, May 1962 photo

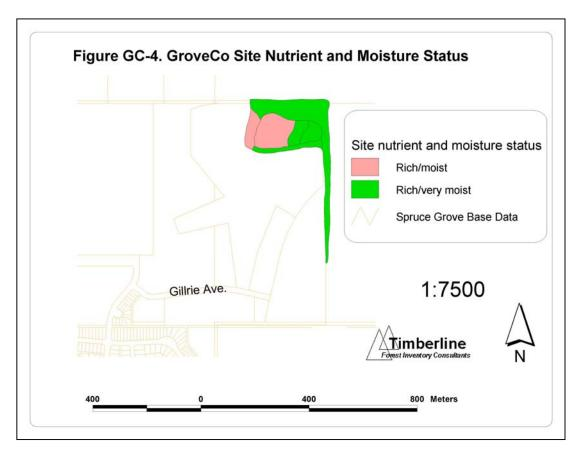


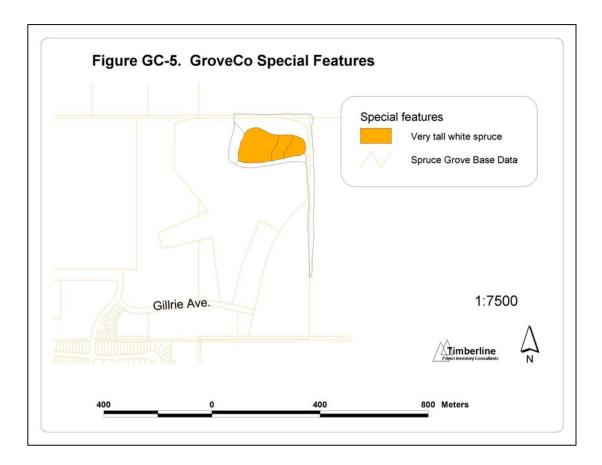
# GroveCo 60 Maps

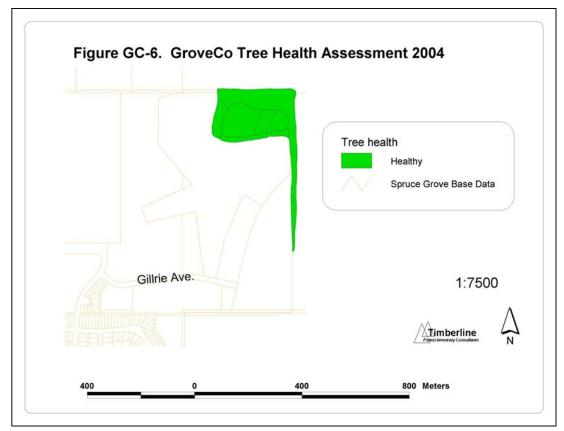


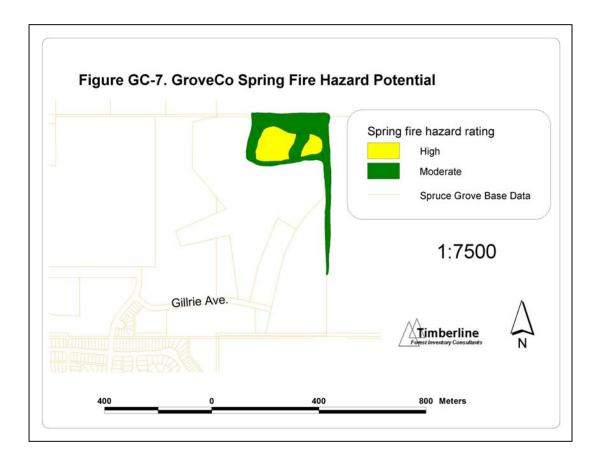


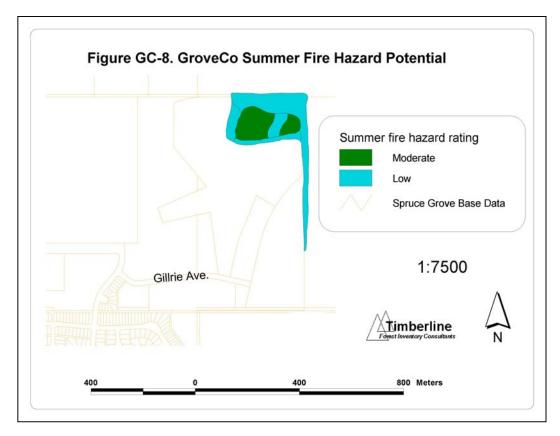


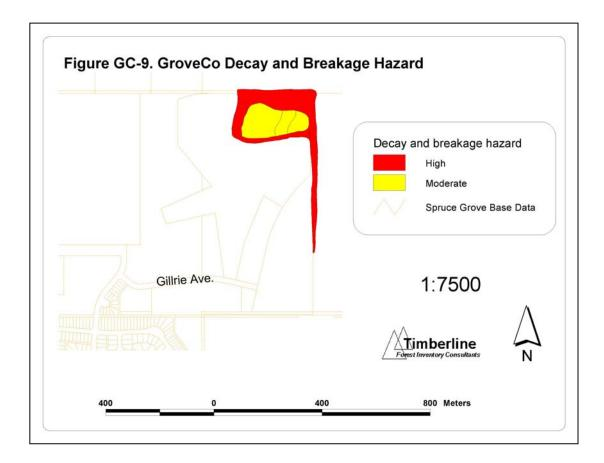


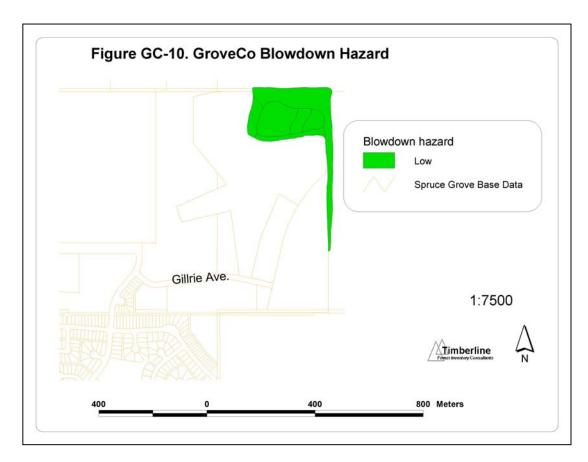


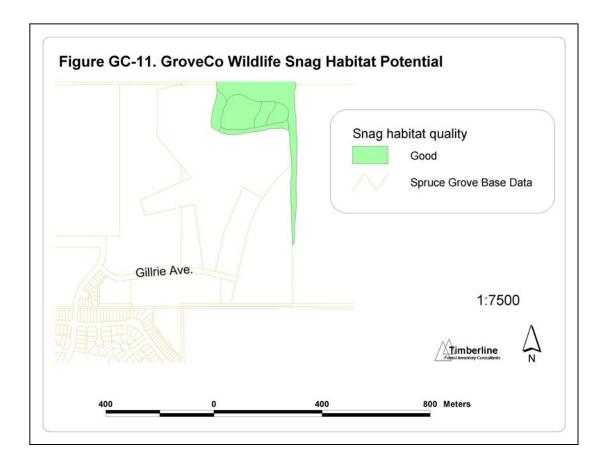












## **Cooke Lands Forest Reserve Maps**

Note: no special features map

